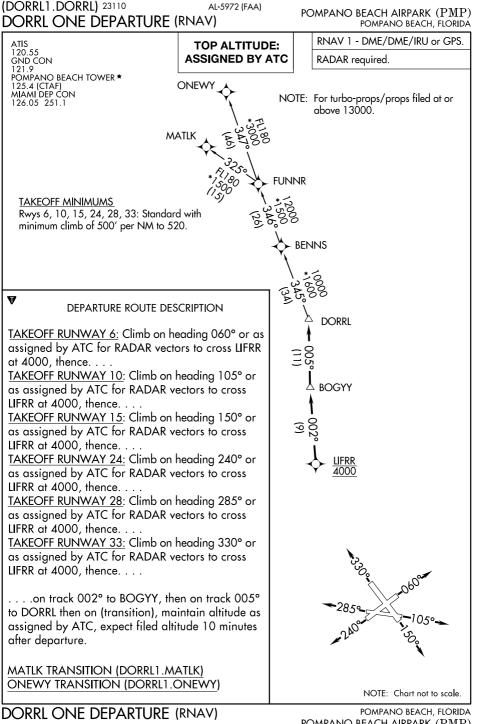


SE-3,

22 FEB

2024

ರ



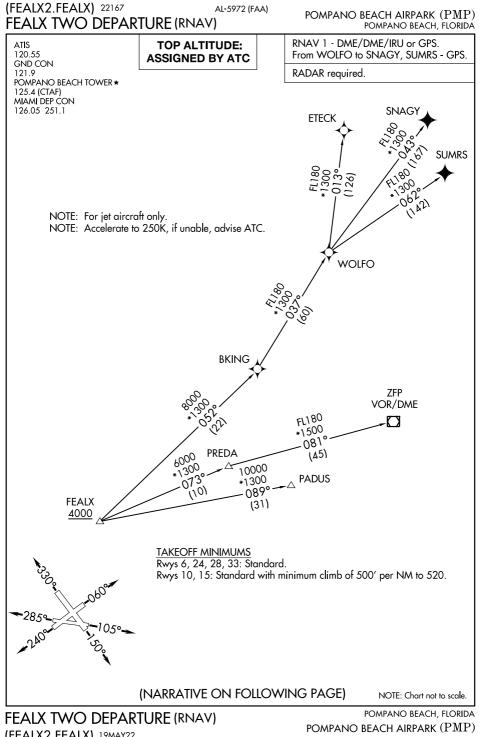
(DORRL1.DORRL) 19MAY22

SE-3,

22 FEB 2024

đ

POMPANO BEACH AIRPARK (PMP)



(FEALX2, FEALX) 19MAY22

SE-3,

22 FEB 2024

đ

22 FEB 2024 to 21 MAR 2024

SE-3,

## V

# DEPARTURE ROUTE DESCRIPTION

TAKEOFF RUNWAY 6: Climb on heading 060° or as assigned by ATC for vectors to cross FEALX at or above 4000, thence. . .

TAKEOFF RUNWAY 10: Climb on heading 105° or as assigned by ATC for vectors to cross FEALX at or above 4000, thence. . .

TAKEOFF RUNWAY 15: Climb on heading 150° or as assigned by ATC for vectors to cross FEALX at or above 4000, thence.

TAKEOFF RUNWAY 24: Climb on heading 240° or as assigned by ATC for vectors to cross FEALX at or above 4000, thence. . .

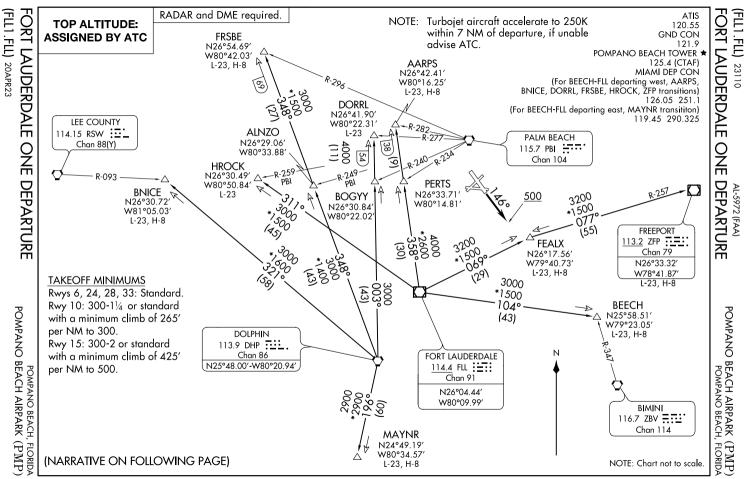
TAKEOFF RUNWAY 28: Climb on heading 285° or as assigned by ATC for vectors to cross FEALX at or above 4000, thence.

TAKEOFF RUNWAY 33: Climb on heading 330° or as assigned by ATC for vectors to cross FEALX at or above 4000, thence. . .

. . .(transition). Maintain ATC assigned altitude. Expect clearance to filed altitude ten minutes after departure.

ETECK TRANSITION (FEALX2.ETECK) FREEPORT TRANSITION (FEALX2.ZFP) PADUS TRANSITION (FEALX2.PADUS) SNAGY TRANSITION (FEALX2.SNAGY) SUMRS TRANSITION (FEALX2.SUMRS) WOLFO TRANSITION (FEALX2.WOLFO)

SE-3, 22 FEB 2024 to 21 MAR 2024



22 FEB 2024 to 21 MAR 2024

SE-3,

### V

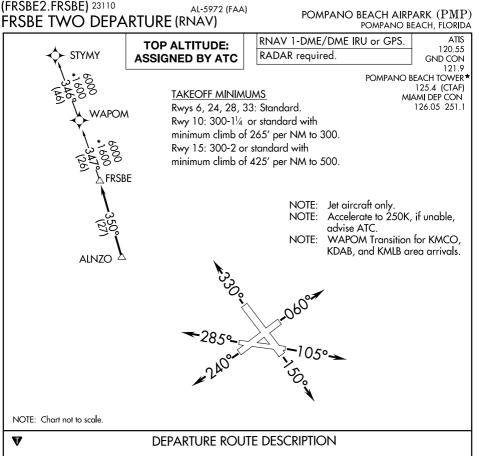
## DEPARTURE ROUTE DESCRIPTION

TAKEOFF RUNWAYS 6, 10, 24, 28, 33: Climb on assigned heading, thence. . . . TAKEOFF RUNWAY 15: Climb on heading 146° to 500, then climb on assigned heading, thence. . . .

....altitude as assigned by ATC, expect RADAR vectors to appropriate transition. Expect further clearance to filed altitude ten (10) minutes after departure.

AARPS TRANSITION (FLL1.AARPS): From over FLL VOR/DME on FLL R-358 to AARPS. BEECH TRANSITION (FLL1.BEECH): From over FLL VOR/DME on FLL R-104 to BEECH. BNICE TRANSITION (FLL1.BNICE): From over DHP VORTAC on DHP R-321 to BNICE. DORRL TRANSITION (FLL1.DORRL): From over DHP VORTAC on DHP R-003 to DORRL. FEALX TRANSITION (FLL1.FEALX): From over FLL VOR/DME on FLL R-069 to FEALX. FREEPORT TRANSITION (FLL1.ZFP): From over FLL VOR/DME on FLL R-069 to FEALX, then on ZFP R-257 to ZFP VOR/DME. FRSBE TRANSITION (FLL1.FRSBE): From over DHP VORTAC on DHP R-348 to FRSBE.

HROCK TRANSITION (FLL1. FROME): From over FLL VOR/DME on FLL R-311 to HROCK. MAYNR TRANSITION (FLL1. MAYNR): From over DHP VORTAC on DHP R-196 to MAYNR.



 TAKEOFF RUNWAY 6: Climb on heading 060° or as assigned by ATC for RADAR vectors to ALNZO, thence....

 TAKEOFF RUNWAY 10: Climb on heading 105° or as assigned by ATC for RADAR vectors to ALNZO, thence....

 TAKEOFF RUNWAY 15: Climb on heading 150° or as assigned by ATC for RADAR vectors to ALNZO, thence....

 TAKEOFF RUNWAY 24: Climb on heading 240° or as assigned by ATC for RADAR vectors to ALNZO, thence....

 TAKEOFF RUNWAY 24: Climb on heading 285° or as assigned by ATC for RADAR vectors to ALNZO, thence....

 TAKEOFF RUNWAY 28: Climb on heading 285° or as assigned by ATC for RADAR vectors to ALNZO, thence....

 TAKEOFF RUNWAY 28: Climb on heading 330° or as assigned by ATC for RADAR vectors to ALNZO, thence....

 TAKEOFF RUNWAY 33: Climb on heading 330° or as assigned by ATC for RADAR vectors to ALNZO, thence....

 TAKEOFF RUNWAY 33: Climb on heading 330° or as assigned by ATC for RADAR vectors to ALNZO, thence....

.... on track 350° to FRSBE, then on (transition). Maintatin ATC assigned altitude, expect filed altitude 10 minutes after departure.

STYMY TRANSITION (FRSBE2.STYMY) WAPOM TRANSITION (FRSBE2.WAPOM)

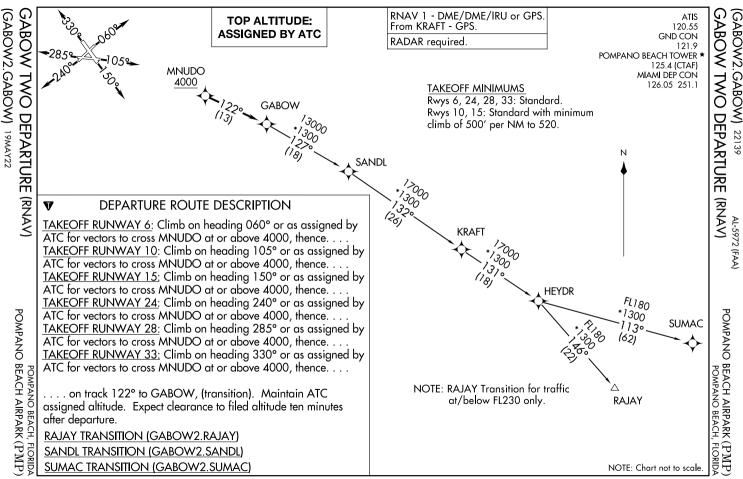
SE-3,

22 FEB

2024

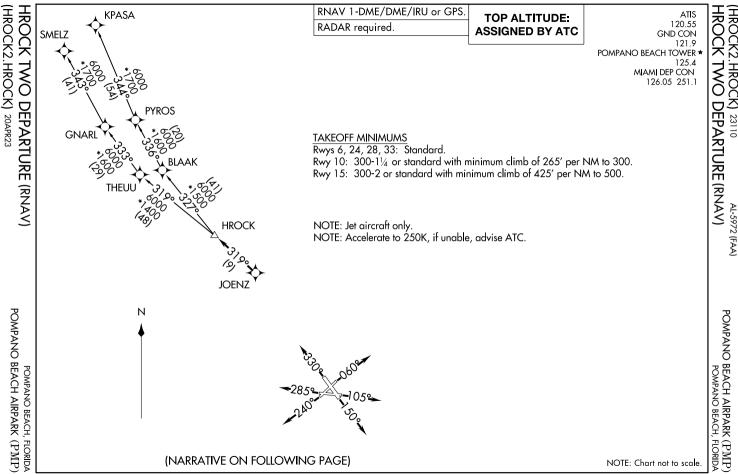
ರ

SE-3, 22 FEB 2024 to 21 MAR 2024



SE-3, 22 FEB 2024 to 21 MAR 2024

#### SE-3, 22 FEB 2024 to 21 MAR 2024



### V

SE-3,

22 FEB 2024

đ

21 MAR 2024

### DEPARTURE ROUTE DESCRIPTION

TAKEOFF RUNWAY 6: Climb on heading 060° or as assigned for RADAR vectors to cross JOENZ, thence. . . .

TAKEOFF RUNWAY 10: Climb on heading 105° or as assigned for RADAR vectors to cross JOENZ, thence. . . .

TAKEOFF RUNWAY 15: Climb on heading 150° or as assigned for RADAR vectors to cross JOENZ, thence. . . .

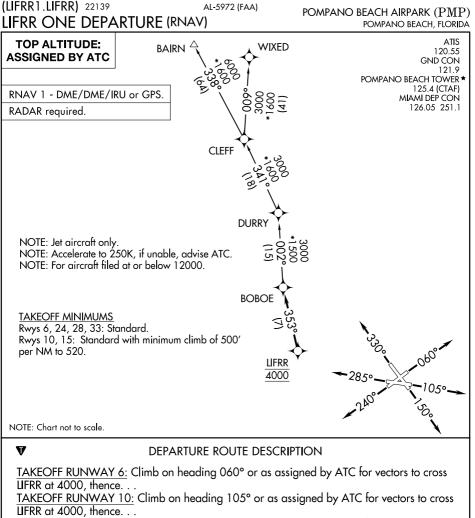
TAKEOFF RUNWAY 24: Climb on heading 240° or as assigned for RADAR vectors to cross JOENZ, thence. . . .

TAKEOFF RUNWAY 28: Climb on heading 285° or as assigned for RADAR vectors to cross JOENZ, thence. . . .

TAKEOFF RUNWAY 33: Climb on heading 330° or as assigned for RADAR vectors to cross JOENZ, thence. . . .

....on track 319° to HROCK, then on assigned transition. Maintain ATC assigned altitude, expect filed altitude within 10 minutes after departure.

KPASA TRANSITION (HROCK2.KPASA) SMELZ TRANSITION (HROCK2.SMELZ)



TAKEOFF RUNWAY 15: Climb on heading 150° or as assigned by ATC for vectors to cross LIFRR at 4000, thence.

TAKEOFF RUNWAY 24: Climb on heading 240° or as assigned by ATC for vectors to cross UFRR at 4000, thence. . .

TAKEOFF RUNWAY 28: Climb on heading 285° or as assigned by ATC for vectors to cross UFRR at 4000, thence. . .

TAKEOFF RUNWAY 33: Climb on heading 330° or as assigned by ATC for vectors to cross LIFRR at 4000, thence. . .

. . .on track 353° to BOBOE, then on assigned transition, maintain ATC assigned altitude, expect clearance to filed altitude within 10 minutes after departure.

BAIRN TRANSITION (LIFRR1.BAIRN) WIXED TRANSITION (LIFRR1.WIXED)

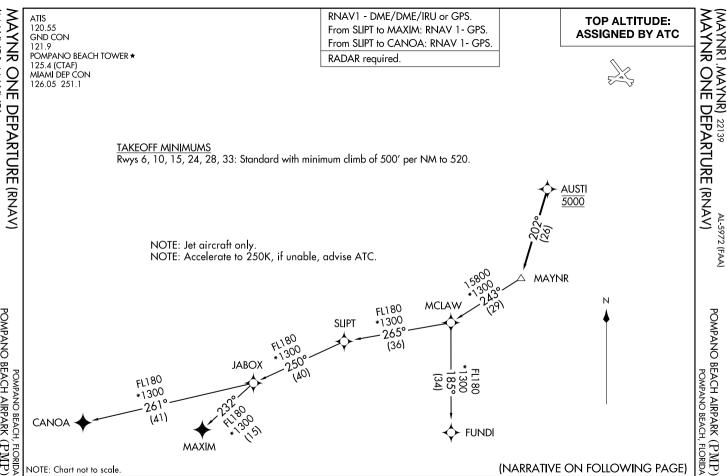
SE-3,

22 FEB

3 2024

đ

SE-3, 22 FEB 2024 to 21 MAR 2024



SE-3, 22 FEB 2024 to 21 MAR 2024

# V

# DEPARTURE ROUTE DESCRIPTION

TAKEOFF RUNWAYS 6, 10, 15, 24, 28, 33: Climb on heading assigned by ATC for vectors to cross AUSTI at 5000, thence. . . .

....on track 202° to MAYNR, then on assigned transition, maintain altitude as assigned by ATC, expect clearance to filed altitude within 10 minutes after departure.

CANOA TRANSITION (MAYNR1.CANOA) FUNDI TRANSITION (MAYNR1.FUNDI) MAXIM TRANSITION (MAYNR1.MAXIM)